Megatrend Urbanisierung

Mit Daten aus dem All zur Umsetzung zukunftsfähiger Städte

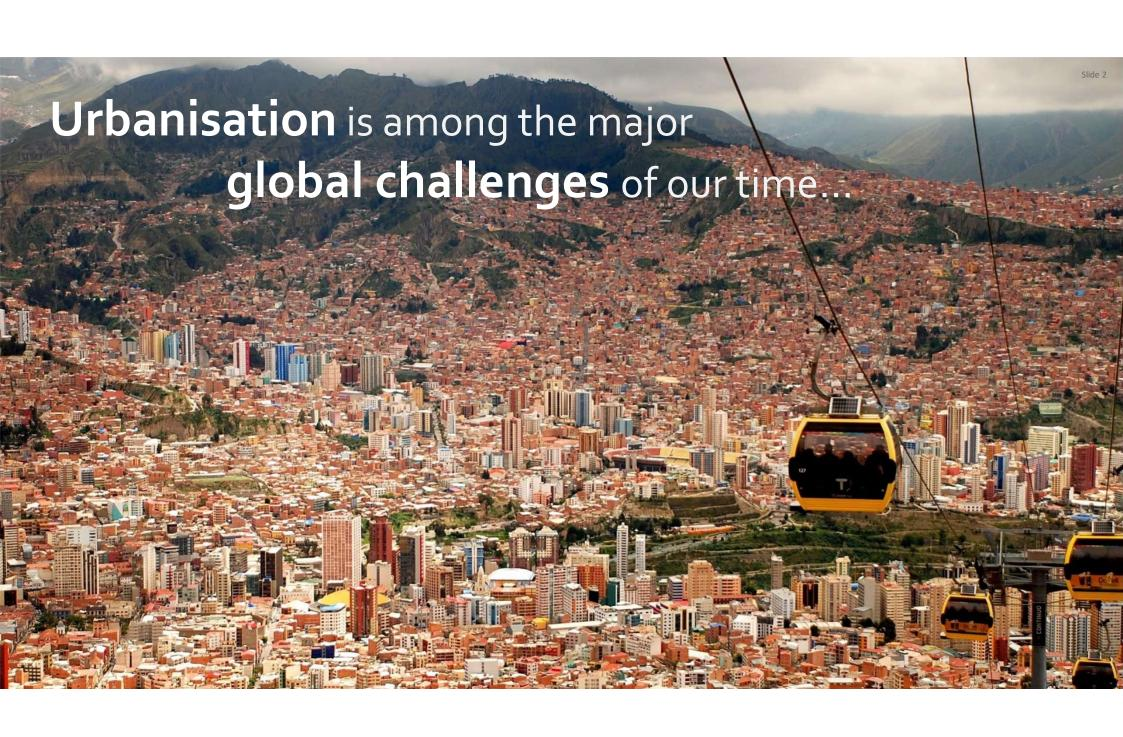
Prof. Dr. Thomas Esch

German Aerospace Center (DLR)
German Remote Sensing Data Center Land Surface Dynamics - Smart Cities and Spatial Development

Stuttgart University of Applied Sciences (HFT)
Faculty of Geomatics, Computer Science and Mathematics
Photogrammetry and Geoinformatics







The **future** is **urban**...

66 % of the global population will be living in cities by 2050

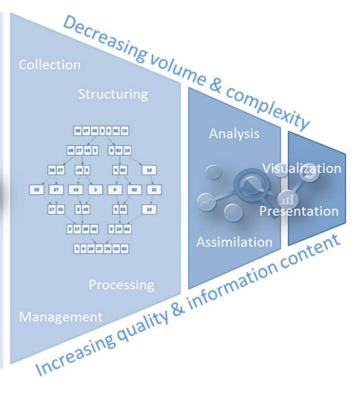
1.5 million people are currently added to urban population per week

83 % of cities are highly vulnerable to disaster-related mortality

80 % of worldwide gross domestic product is generated in cities

Monitoring Global Urbanization from Space







Technology and Data for Sustainable and Resilient Future Cities



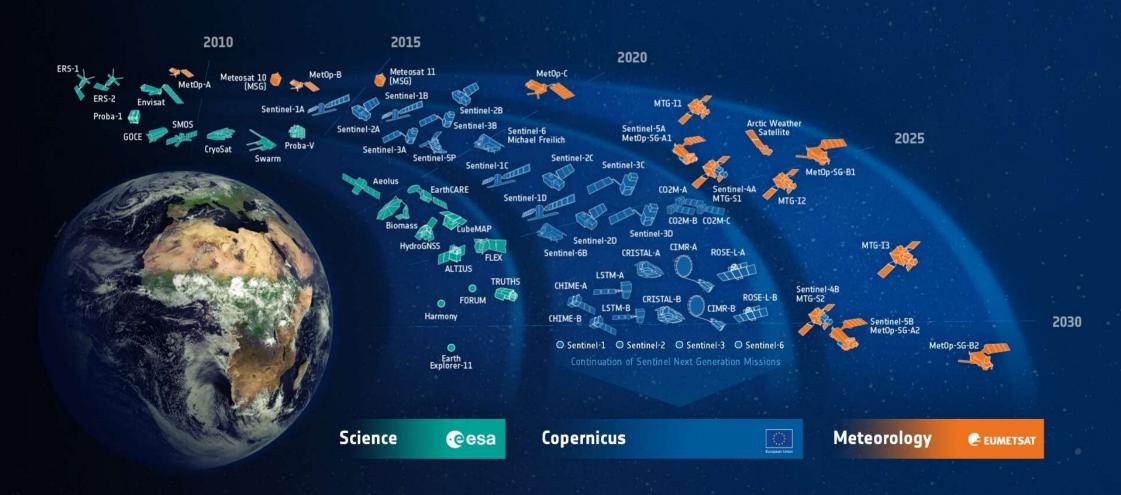
Big Earth Data

Smart Data Analytics

Actionable Information



ESA-DEVELOPED EARTH OBSERVATION MISSIONS





WSF

WSF imperviousness

WSF population

WSF evolution

WSF₃D

Settlement extent 2015, 2019

Percent impervious surface 2019

Population distribution 2019

Settlement growth 1985 – 2015 (annual)

Building area, height, volume 2019 (2012)

Sentinel 1, Sentinel 2

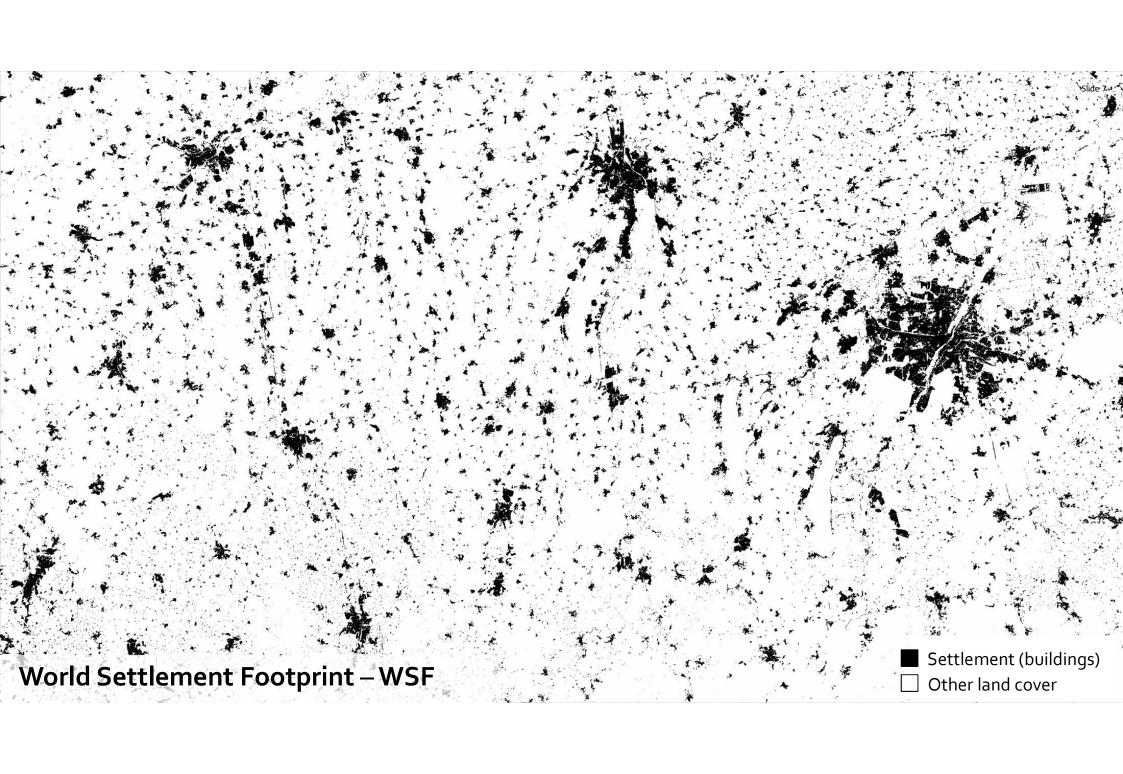
Sentinel 2, WSF

WSF imp, population stats

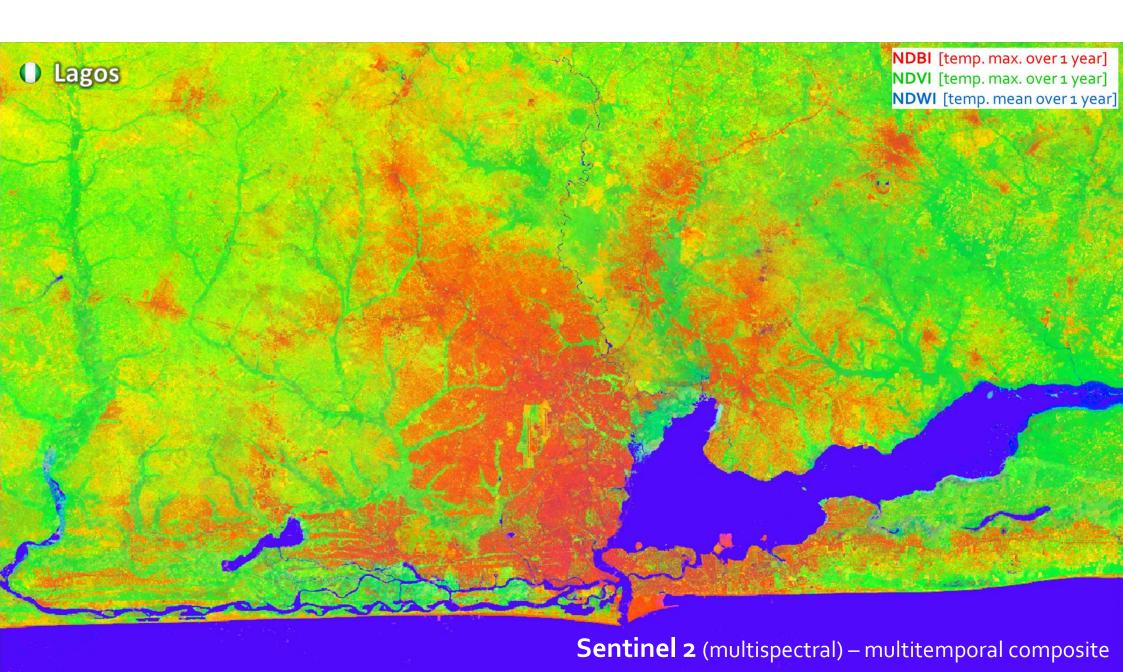
Landsat, WSF


TanDEM-X, WSF

10 m ground resolution
10 m ground resolution
10 m ground resolution
30 m ground resolution
90 m ground resolution





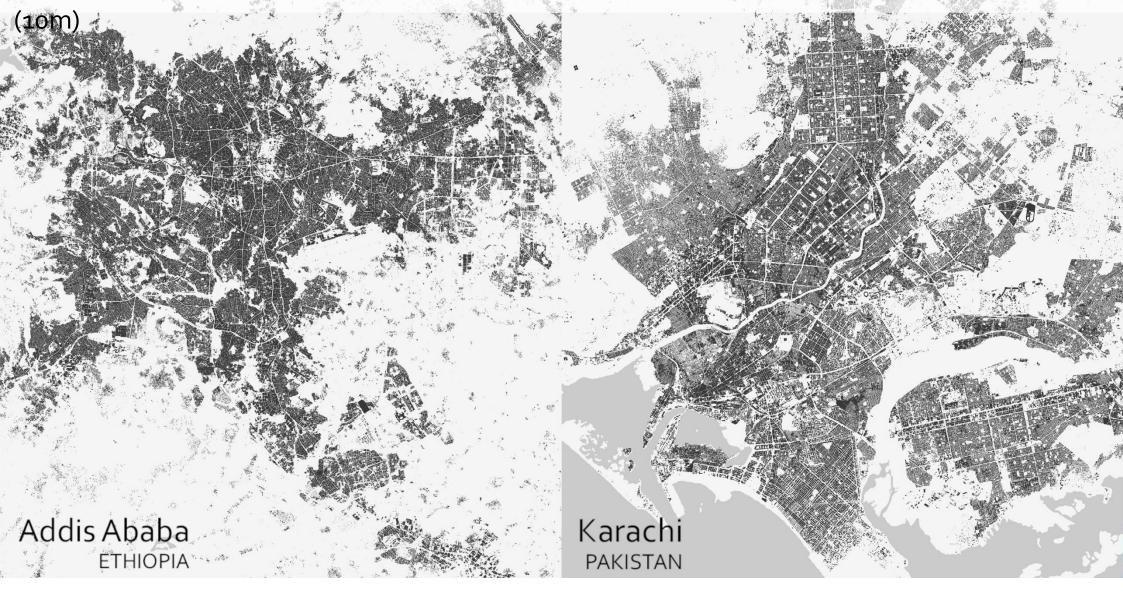




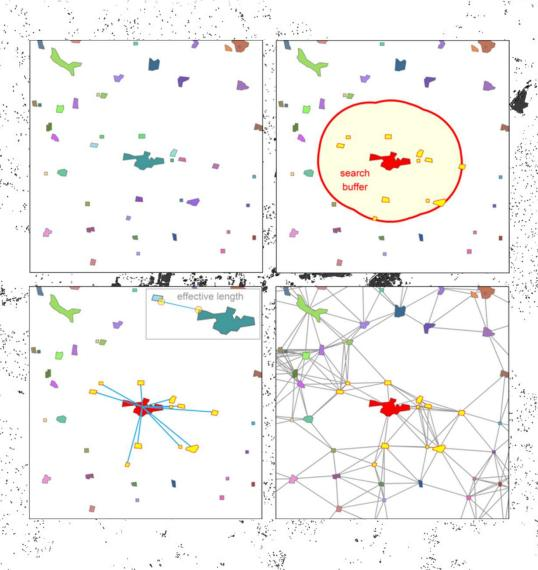


World Settlement Footprint – WSF

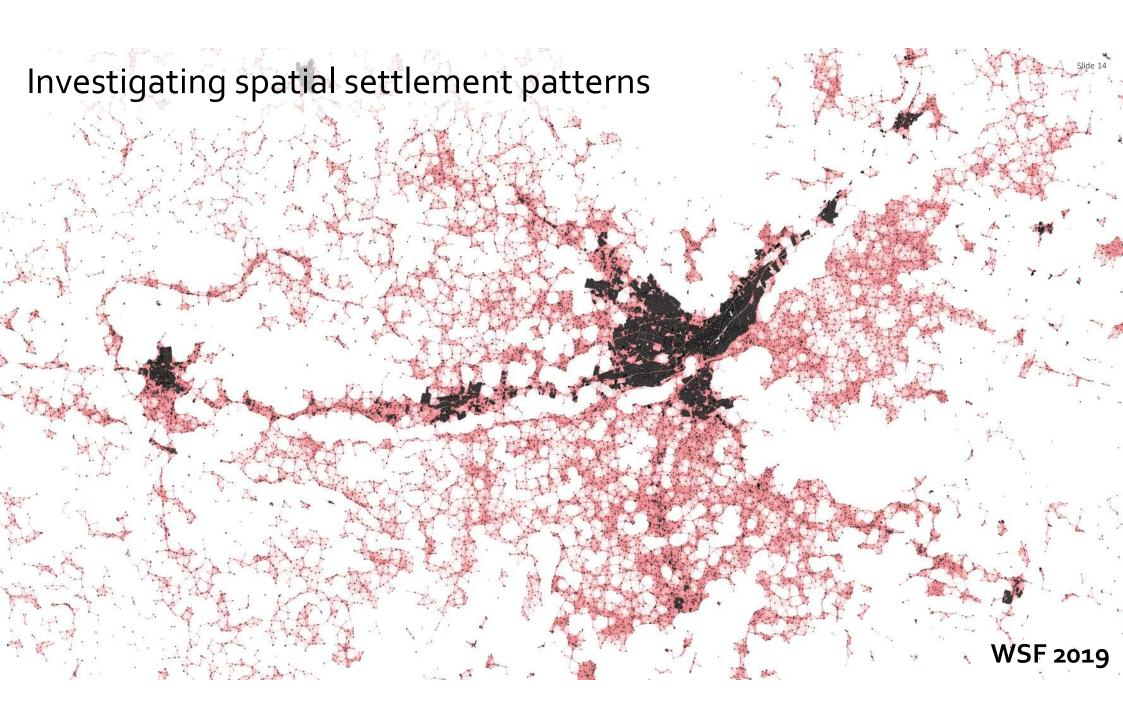
World Settlement Footprint 2019 (WSF 2019)




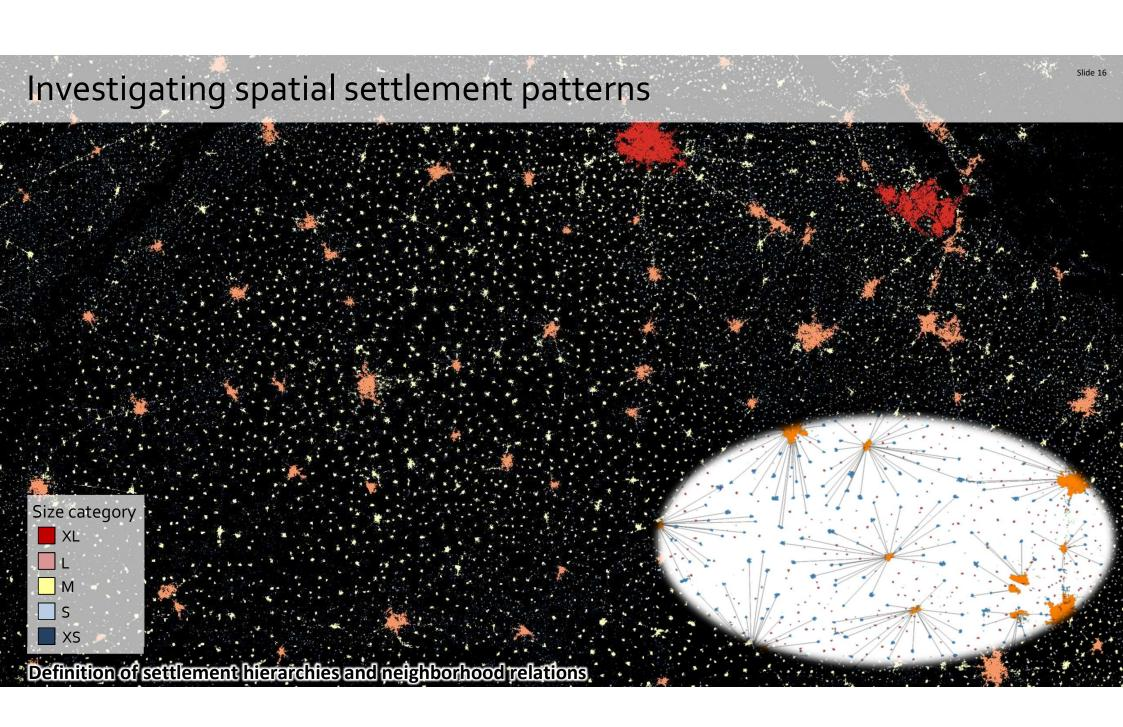
Investigating spatial settlement patterns

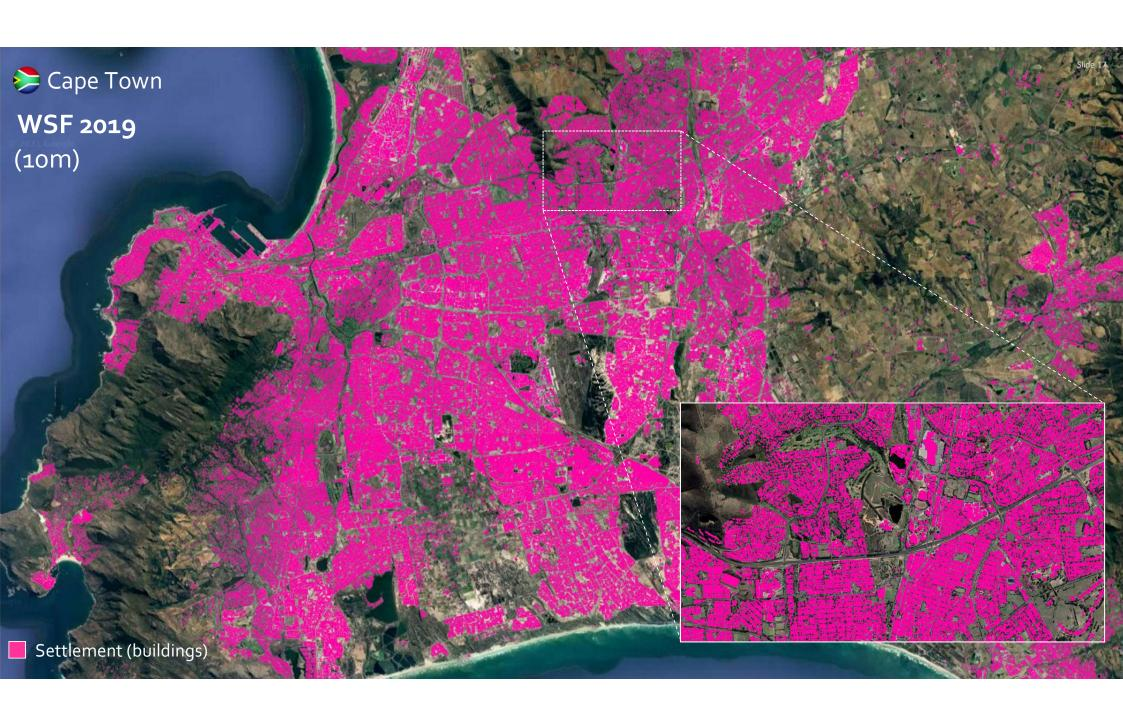


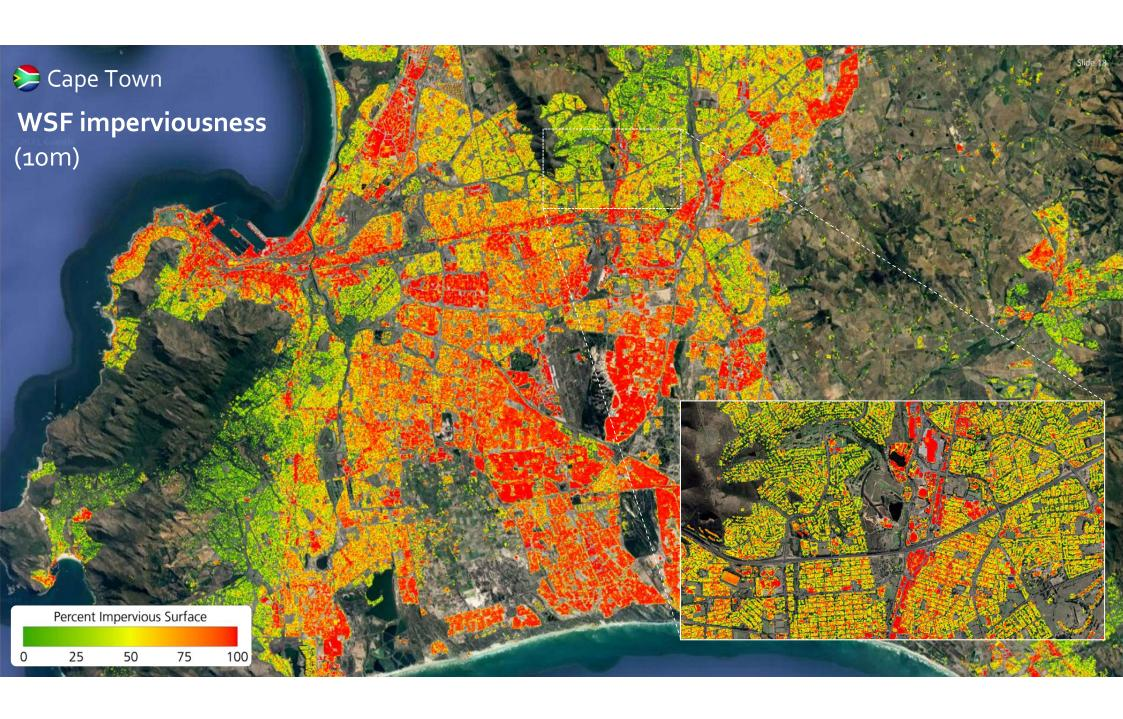
WSF 2019

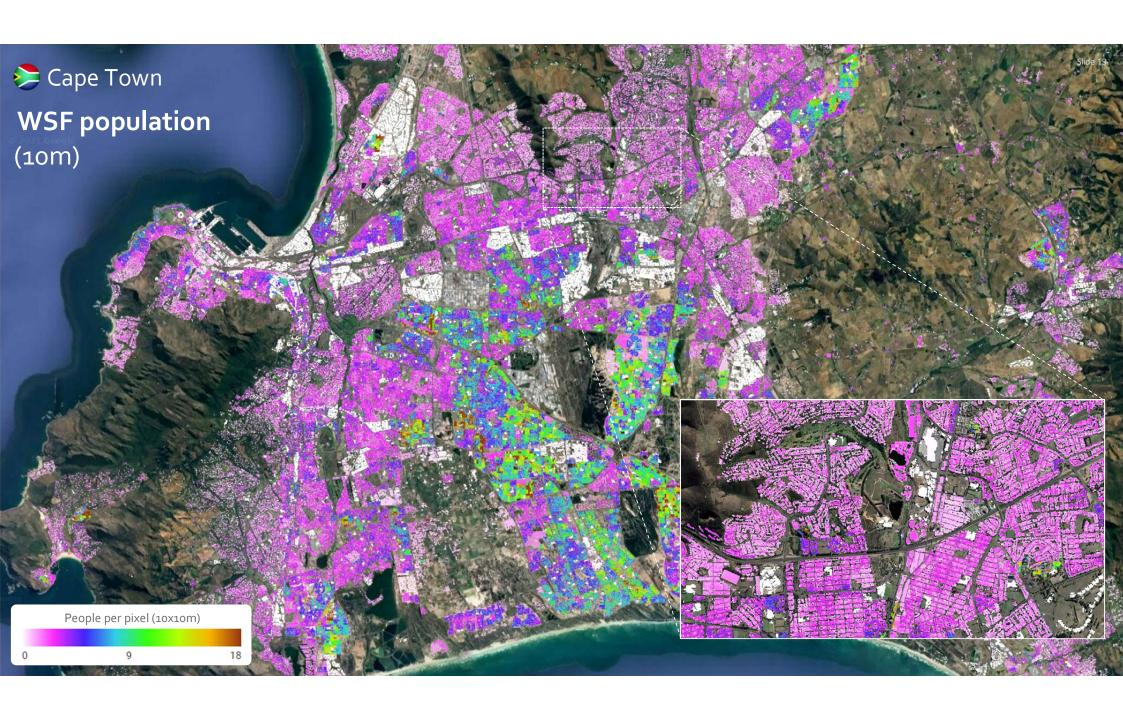




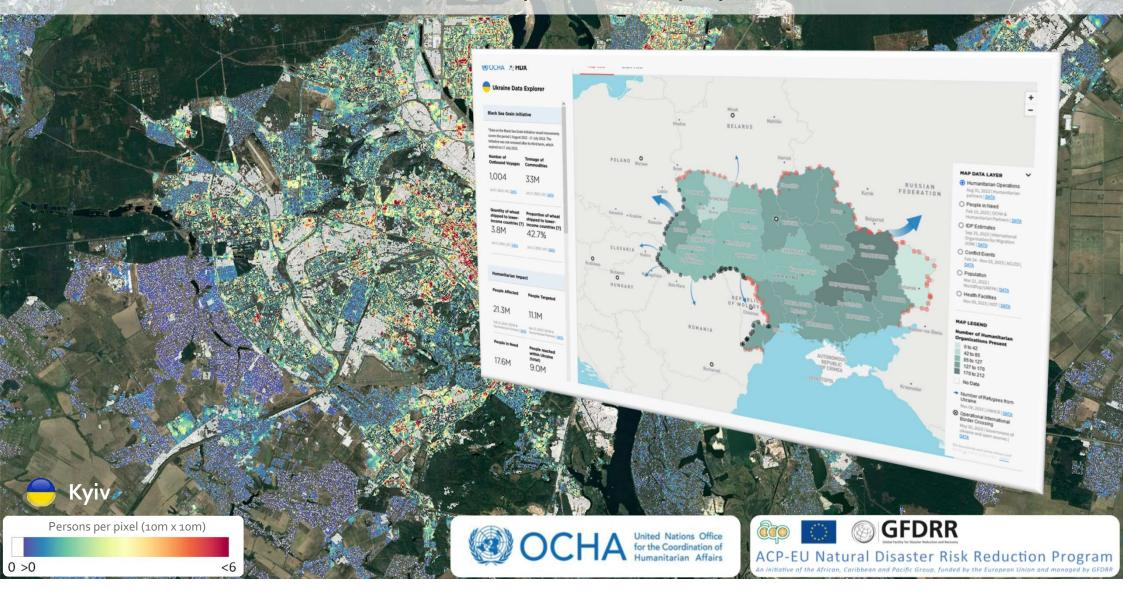


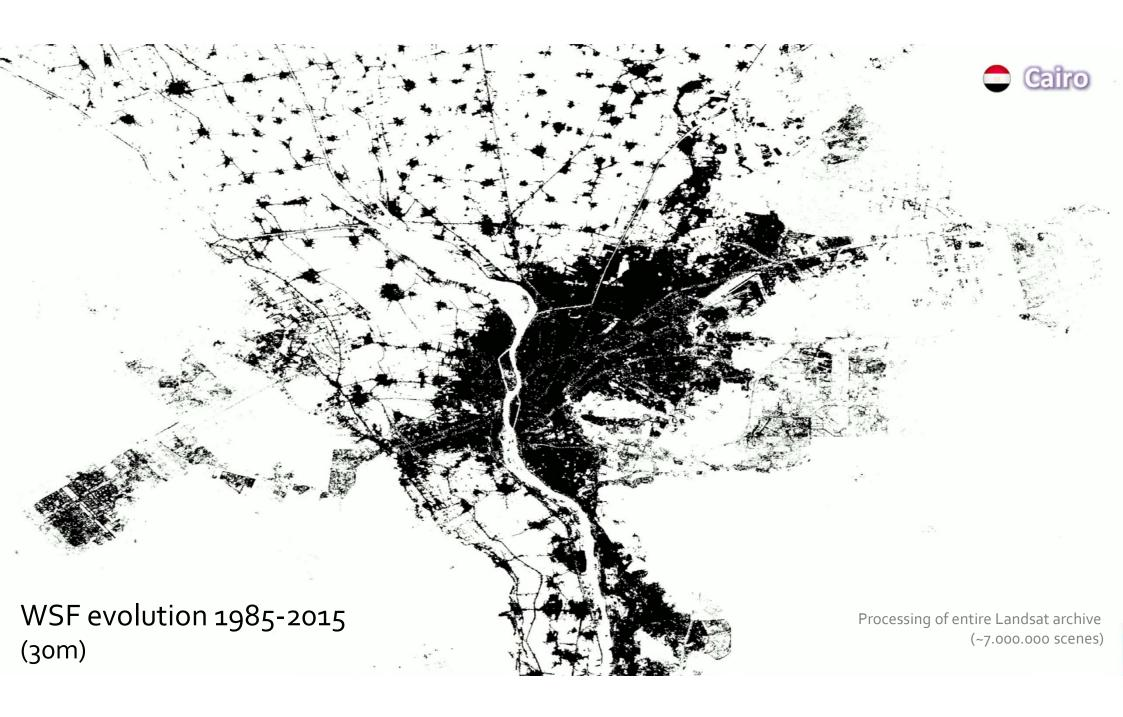


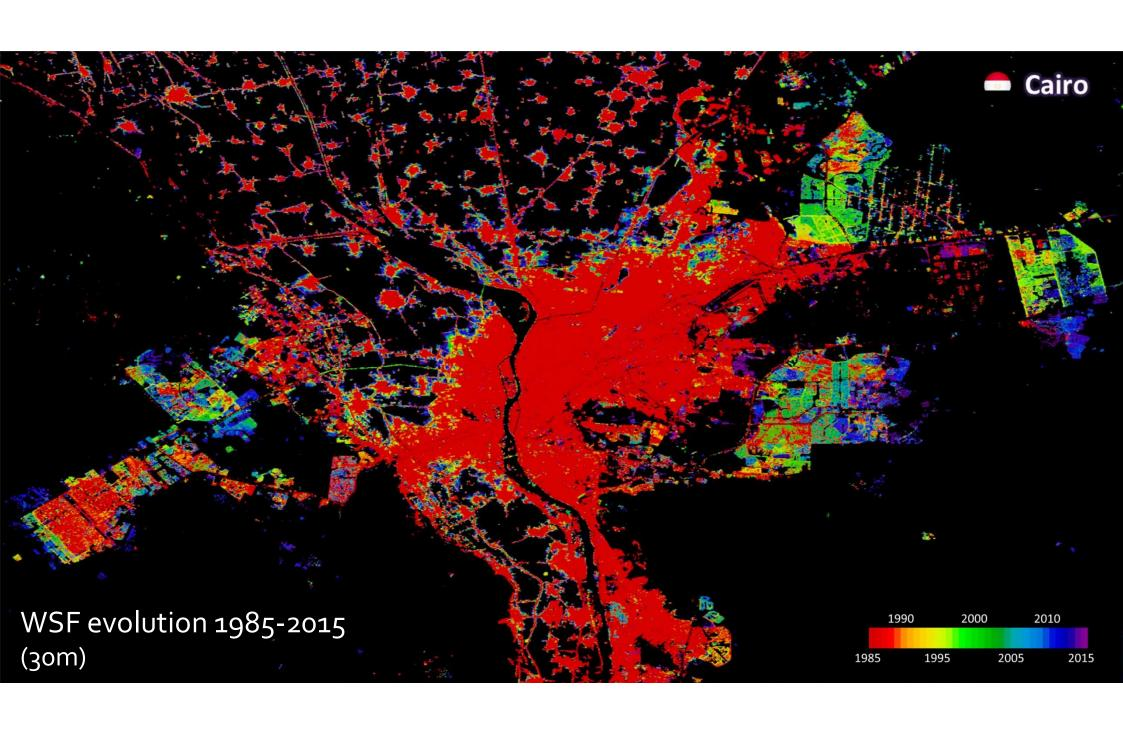


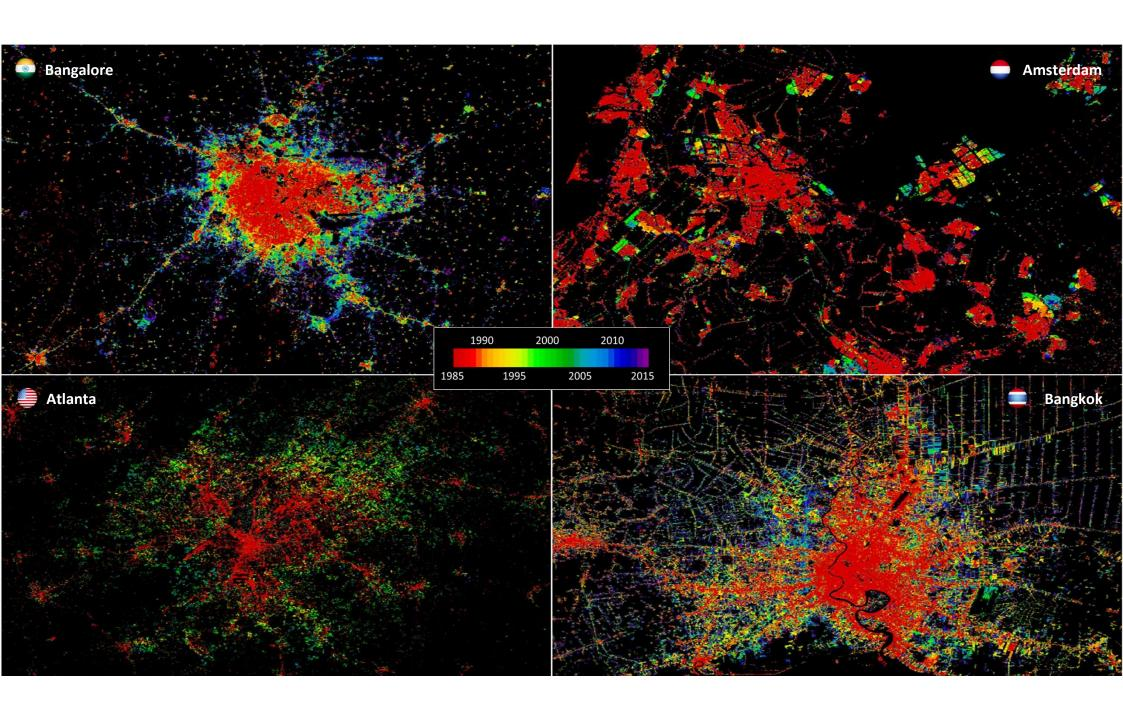


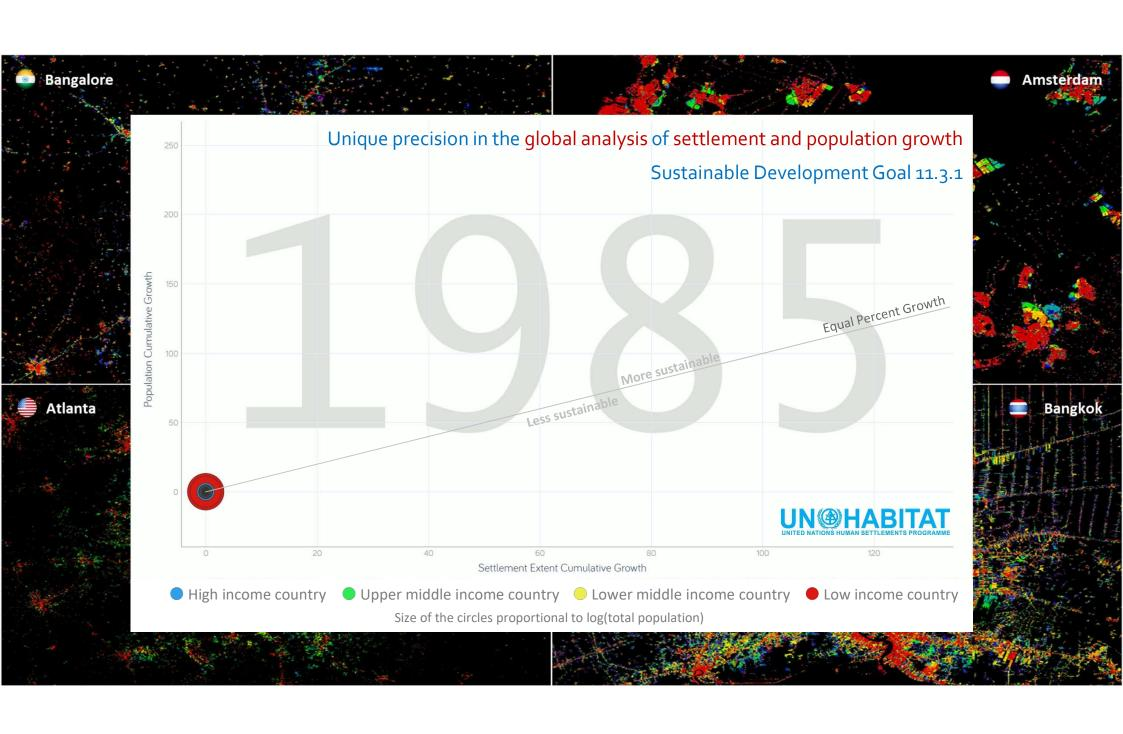
Humanitarian aid for Ukraine: Up-to-date population distribution





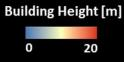







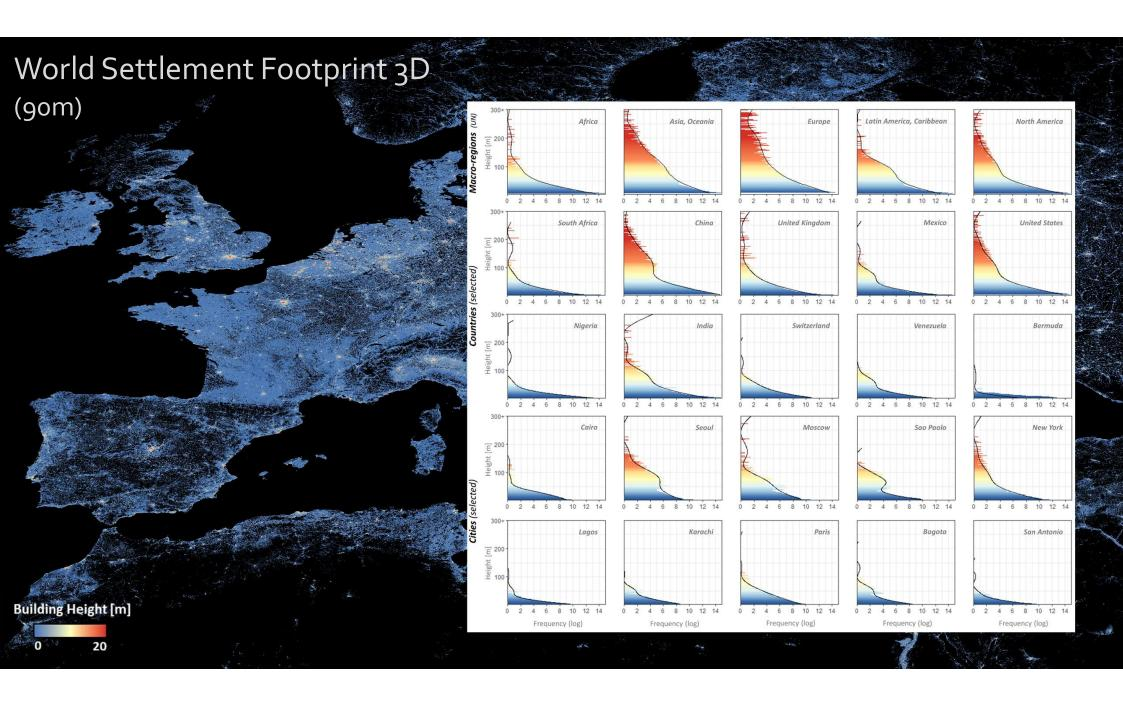
World Settlement Footprint 3D (90m)

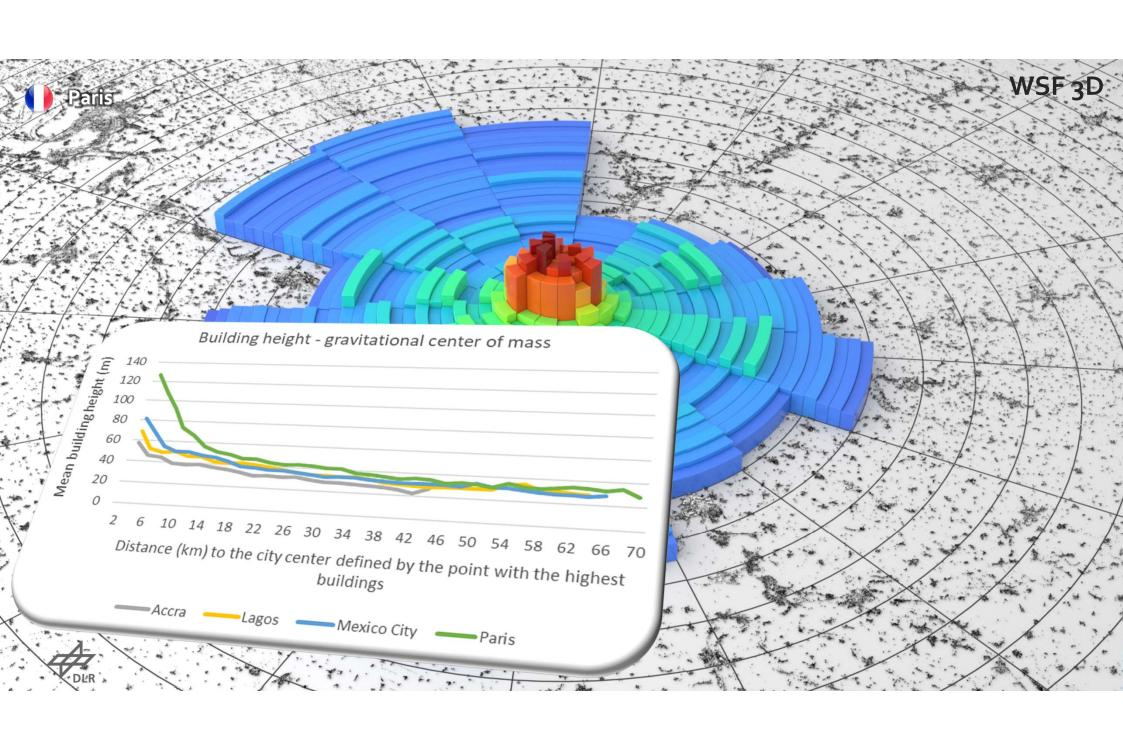





First worldwide 3D mapping of entire built environment

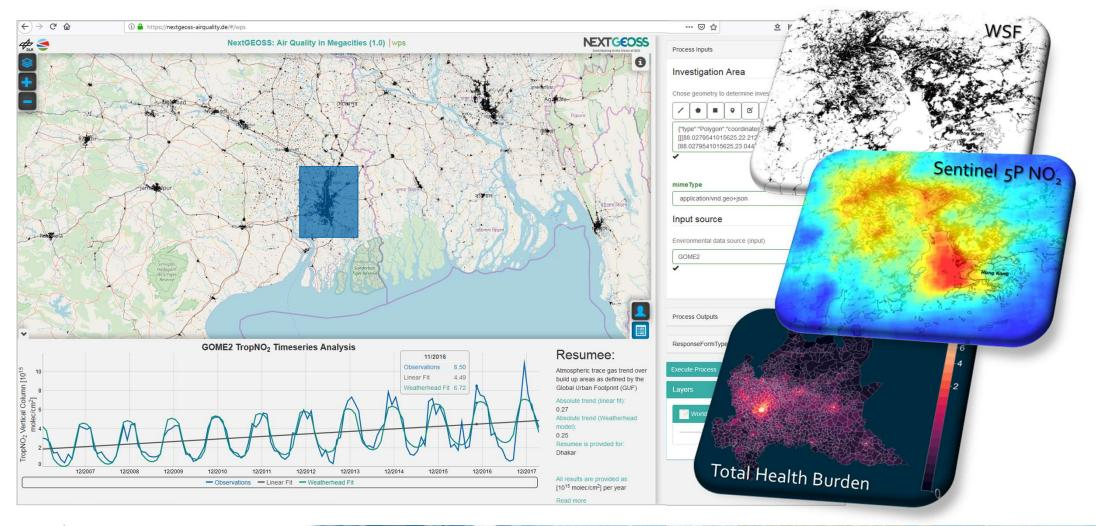






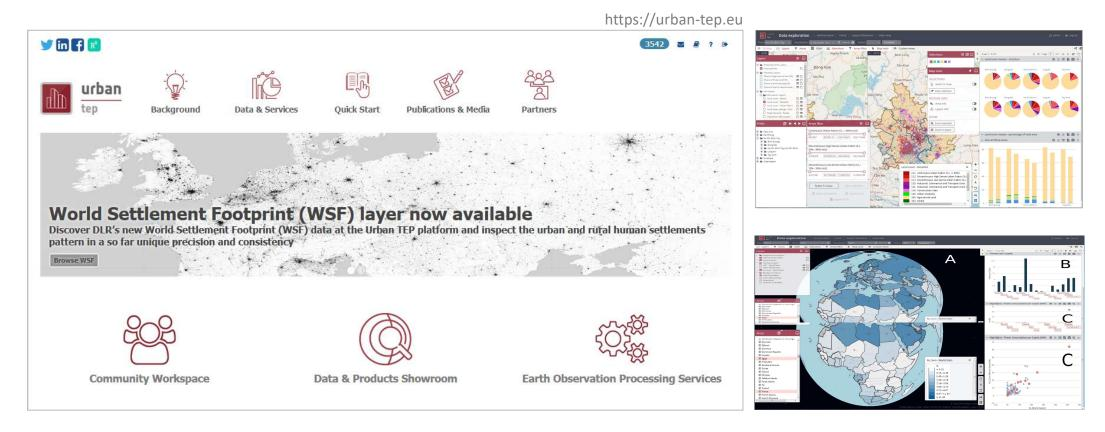


Data and Information Fusion





Enabling Technologies for Innovation and Knowledge Transfer



Initiate a critical shift in the use of **Earth Observation data** by creating **open and participatory platforms** that enable any interested user from academia, business, planning, and government to guery or generate **thematic information** on the state and evolution of the built environment



Establishment of developments in science, planning and economy

Evidence-based policy advice and decision support

Knowledge and technology transfer





BBC

COLUMBIA



Vielen Dank für Ihre Aufmerksamkeit!

Email: thomas.esch@dlr.de \ thomas.esch@hft-stuttgart.de | Telephone: +49 8153 28-3721 | Cell phone: +49 172 5323460